

Atlanta BeltLine Redevelopment Plan

DRAFT

PREPARED FOR

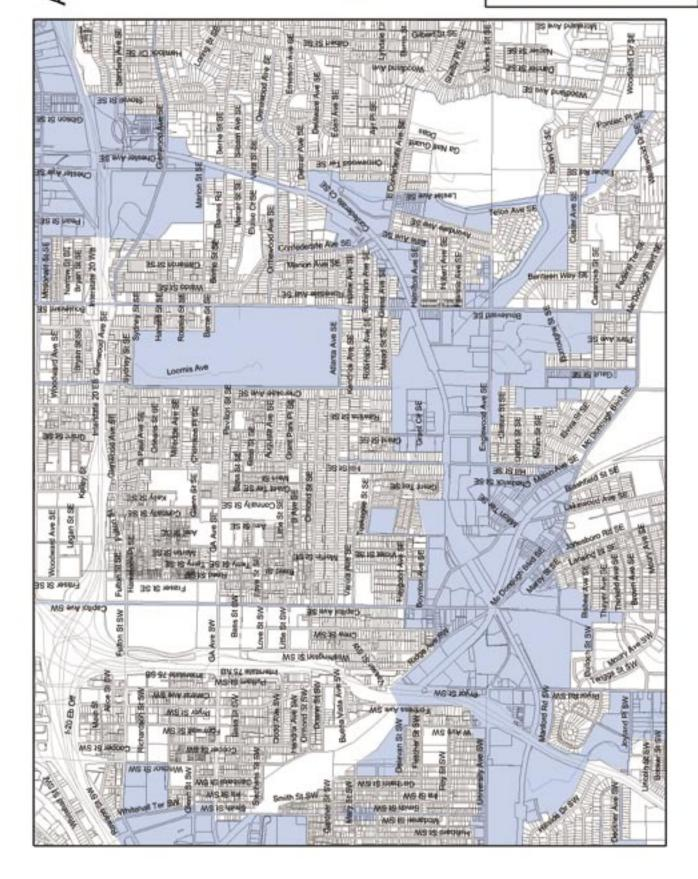
The Atlanta Development Authority

Exhibit A: Maps of the BeltLine Redevelopment Area/

BeltLine Tax Allocation District

MAP 1

Legend



Atlanta BeltLine

MAP 2

Legend

Parcel boundaries

Bettline TAD boundary

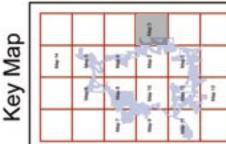
Lakes and rivers

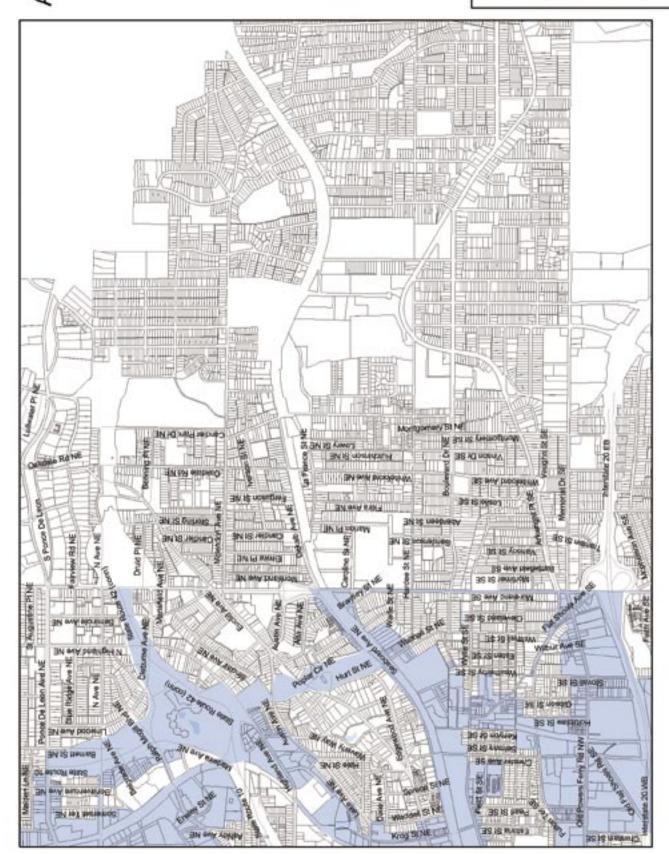
	-
	25
1 1 1 1 1 1 1 1 1 1 1 1 1 1 1 1 1 1 1	000
	35
HILL HISTORY & SECTION AND SEC	B
	A
	- 1
	tim
THE PROPERTY OF THE PARTY OF TH	April 1
	X.
118 2 1	20.0
	AM.
& St. S.	600
8 Invary promer	100
日子多片一个一点。	200
SALE MANUAL SALE AND	433
3NIS 999-	51
等 计数据	- 11
	- 0
	- 11
THE WASHINGTON TO THE WASHINGT	201
	300
THE TAX OF THE PARTY OF THE PAR	5
A THE WEIGHT AND THE	
	8
District State of the State of	2
	25
3 O S MAY HOUSE THE BUSINESS OF THE PARTY HOUSE	1/1
The state of the s	1
Gordenes Se Consil St. Se Gregory St. ME 1 Open No Dr. No. 1	ALC: N
	4
The state of the s	A)
NISHOUT TO SELECT THE PARTY OF	40 U
	#III
	ă
M DEPARTURE OF THE SUPPRISON S & S	All
	B
	-
THE CAN DE THE THE THE THE THE THE THE THE THE TH	죕
Markey C Misconery To The	0
	獲
BNILL WENT SEEDS ALVOND	2
	5
THE REPORT OF THE PERSON AND THE PER	线目
3N env enough 3 c c 2 2 2 2 2 2 2 2 2 2 2 2 2 2 2 2 2	海川
B ck S	#
THE PROPERTY OF THE PROPERTY O	
\$ \$00 A SON 30 SING 100 B M	ы
SAME AND THE SAME SAME SAME SAME SAME SAME SAME SAM	ÆЩ
THE PARTY OF THE P	.71
South State Carrier State Stat	
The first of the party of the p	
1 7 17 17 17 17 17 17 17 17 17 17 17 17	31
B BURNERS CONTRACTOR OF THE STATE OF THE STA	
8 3418 Magney 2 2 3918 km	481
	444
25 to among	111
LULL LULL LULL LULL LULL LULL LULL LUL	991
IN STATE OF THE ST	1/
MATERIAL SALES OF STREET WAS ONLY SON A STREET WAS ONLY SON A SON	Car
MAN IS THAT I THE	Λ
	$\langle A \rangle$
MN S THURSE AND S	2
MN S was MN S was N S Was A S	30
	5
With countral A S Wit & colors A S With S With S Colors A S With S Wit	
With Secondary S S S S S S S S S S S S S S S S S S S	1
	11
5 MN IS AURCH OF MASS OCCUPANTS AT THE STATE OF THE STATE	
	71
	LE
THE PARTY OF THE P	
Mys bogs Mc w poss	-
	gw.

MAP 3



Legend





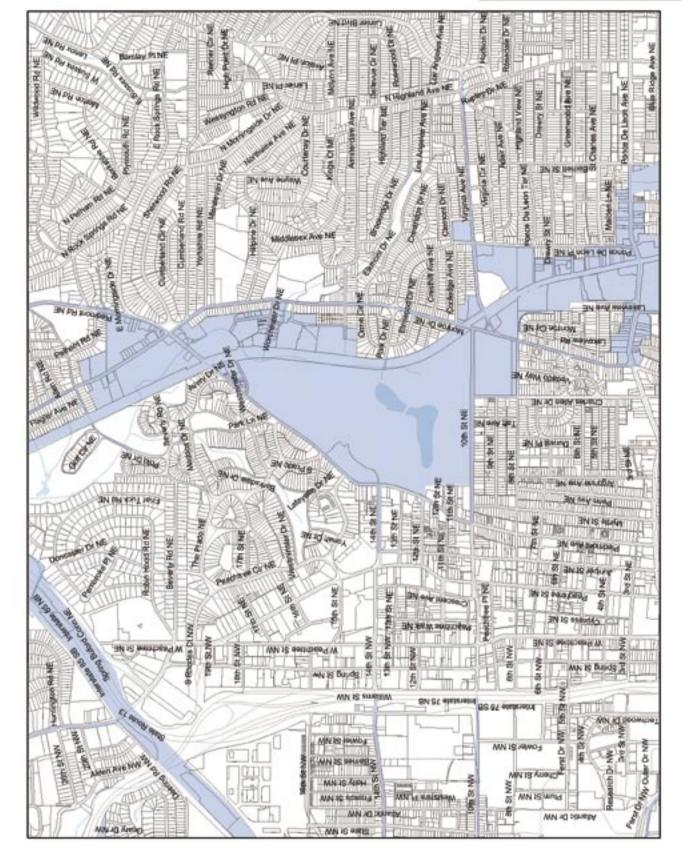
MAP 4

- Bettine TAD boundary
- Lakes and rivers

☐ Parcel boundaries

Legend

			i		
i	4	T	i	1	
	1	i	i	152	-i
		ì	ì	1	Г



MAP 5

Legend

Parcel boundaries

Bettline TAD boundary

Lakes and rivers

N. H. Mary Army Community		
the political Actions		AND FRANCE OF THE PARTY OF THE
LIPPA FRANC	The state of the s	HALL WELL
	NO. OF THE PERSON NO.	
	May 2	
	700 N / N / N / N / N / N / N / N / N / N	
SA FOR ALCO	WASHING Armend Rid N	B AN AD MAINTENANA.
	ALC: NO STATE OF THE PARTY OF T	
		SN se Discontinue
Weeter Bilds	Moroego Way No.	BY S. PRINCIPAL OF THE PROPERTY OF THE PROPERT
	The second secon	
2h Fe si Que		¥ 1
一直进入	an o ucaso	This words To the standard of
A SASALONANA SASALONANA		
	The second secon	
	and the same	SNIE POLICE
		2N S LOWERT
V//// 140:111.	d surging	
	M. Call	The state of the s
A STAN LEW SERVICE THE STAN LE	BN S WITH SN S WORKEN	
	S S S W READ DATE ONLY	
BN UT URALL		The state of the s
I DN NO 4power		
Martines Or NW d 3N PH HORISTON		20 Divined in the
1 1 1 1 1 1 1 1 1 1 1 1 1 1 1 1 1 1 1		Wilming McC. Scale Hillim Wilder
and here is MV they see		1111
ANNE		
Haberstreen Fig NW		4 19 may 17 1 1 1 1 1 1 1 1 1 1 1 1 1 1 1 1 1 1
	Man forth participation	Democr Dr WV
DATE OF THE PROPERTY OF THE PARTY OF THE PAR		Deprivate Dr HW
	WA 10 SKIWING	MN AD THEY BOD

Atlanta BeltLine

MAP 6

Legend

Parcel boundaries

Bettine TAD boundary

Lakes and rivers

Key Map

20 AND STREET OF THE STREET OF	Tall of bostoned &		an powerfulant
Lebenthari Fili NV	MAN AD PROMING	B Deliverant Dr NOV	
Which Appendix	AWA 40 epithanen		
	AN IO SPINO		MN S COME AND S COME A
	Elysian Yeey NY By MN 1g noesy MN 046g s		
			Constant of the constant of th

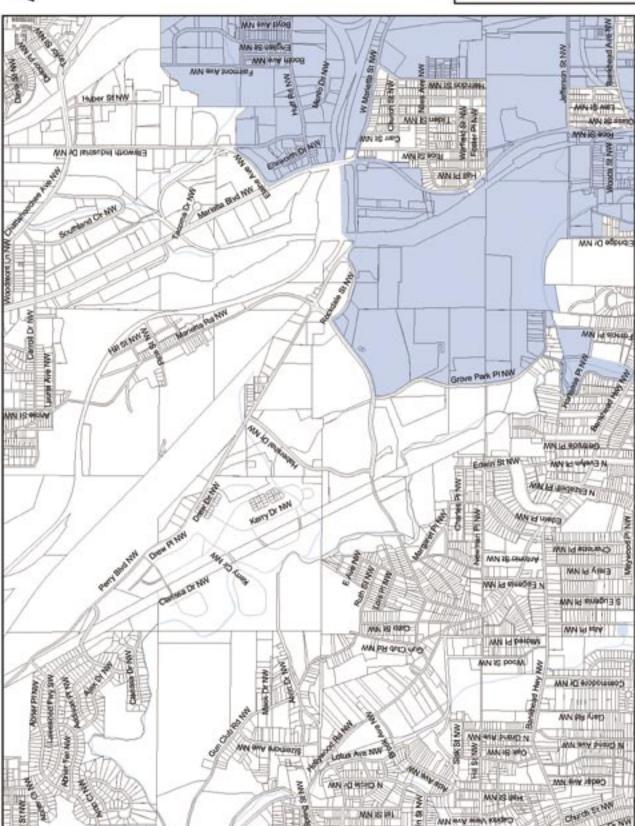
MAP 7

Parcel boundaries
 Betline TAD boundary
 Lakes and rivers

Legend

*

				i		
Г	ì	T	F	i	1	
Г		1	N.	i	15	-i
Г			100	ì	15	

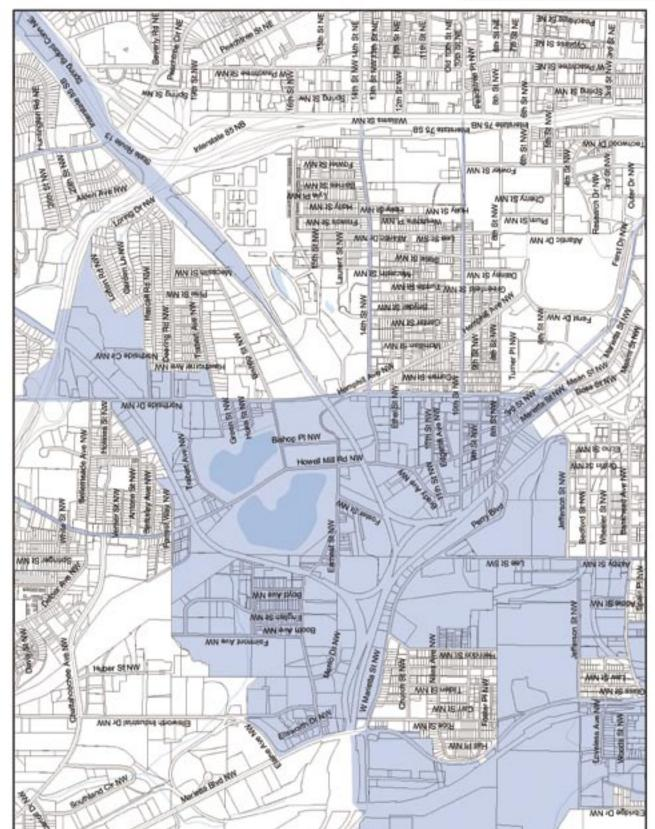


MAP 8

Bettine TAD boundar
 Lakes and rivers

Legend

			i		
ì	T	F	i	1	
	1	i	i	15	i
		ì	ì	8	Г

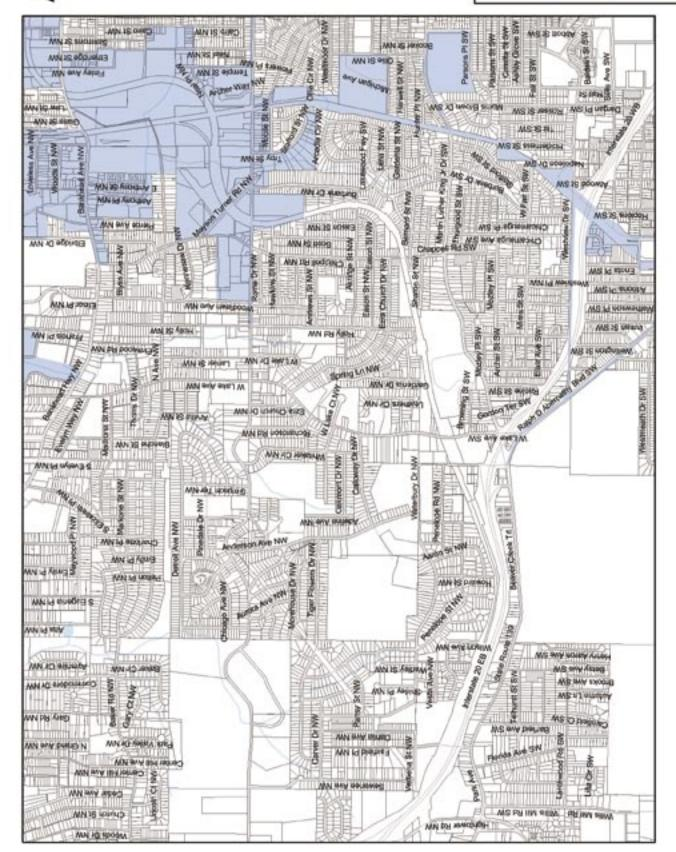


MAP 9

Bettine TAD boundary
Lakes and rivers

Parcel boundaries

Legend



MAP 10

Legend

- Parcel boundaries

- Bettline TAD boundary
- Lakes and rivers

			i		Γ
ì	Th	F	i	1	
	1	i	1	15	-i
Т		ì	î	1	Г

M 18 section of the s
AS ANY DECEMBER 18 TO SERVICE AND SERVICE
ANS ASSECT
MS IS IONAL MAS IS
MN 85 SEQUENT AND 35 DOUBLE AN
ANS CHARLES AND CH
MAN IS NAMELY AND ASSESSED AS A MAN ASSESSED AS A MAN ASSESSED ASS
We defined the second of the s
MAN IS AMERICAN MIS AS NOT BE AND BE
ANN REPROPERTY OF THE PROPERTY
MANICANT BY AND AD HOLD BY AND AD HOLD AND
Management of the Company of the Com
MN ACT STATES AND STAT

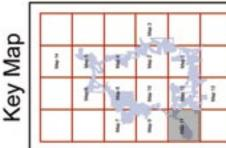
Atlanta BeltLine

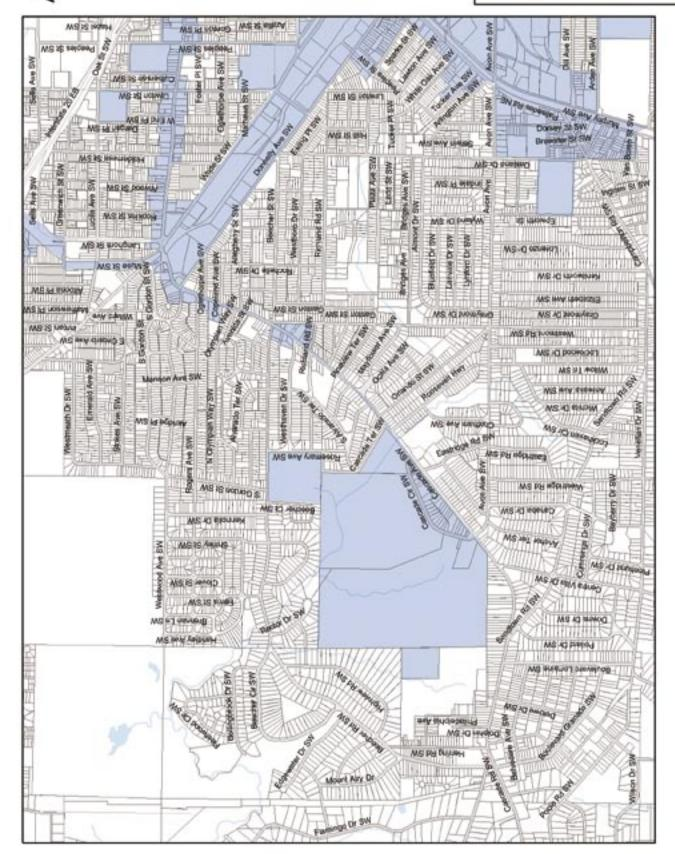
MAP 11

Bettine TAD boundary
Lakes and rivers

Paroel boundaries

Legend





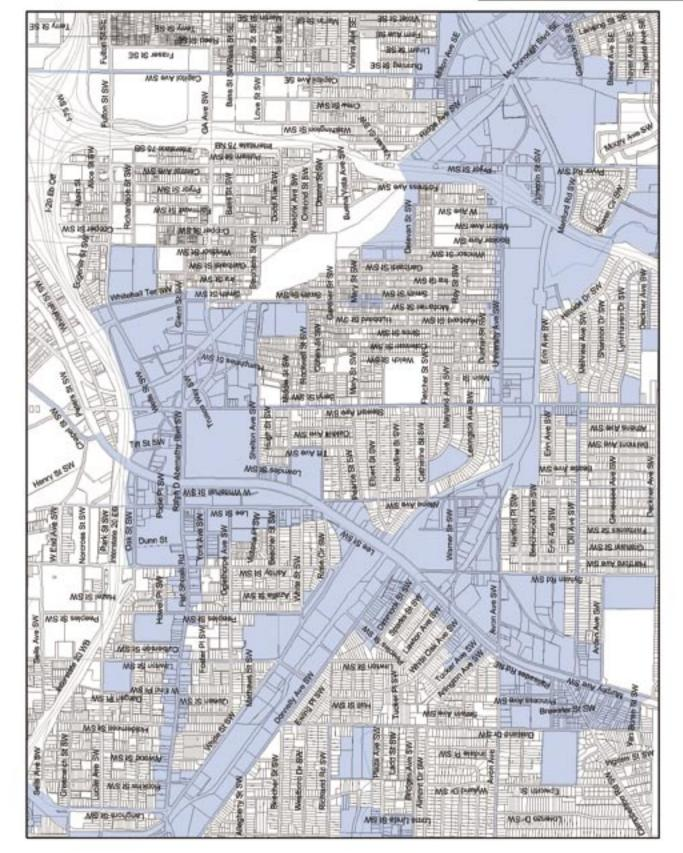
MAP 12

Beltine TAD boundary
Lakes and rivers

- Parcel boundaries

Legend

			i		
ì	Th	PF.	i	ī	
	1	in	i		-1
		ì	ì	S.	

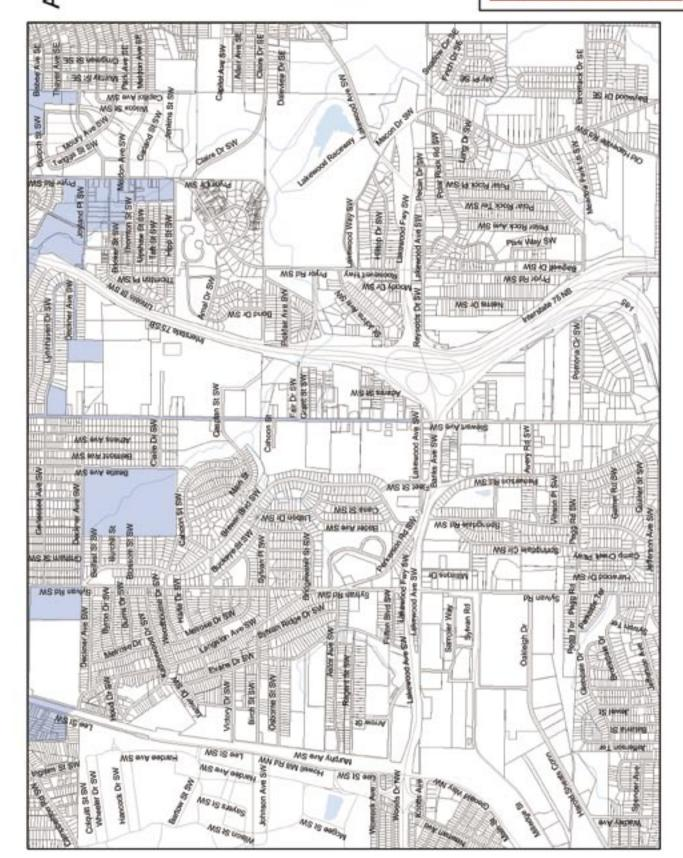


MAP 13

Beltline TAD boundary
Lakes and rivers

Paroel boundaries

Legend



MAP 14

Legend
Parcel boundaries
Bettline TAD boundary
Lakes and rivers

\$

			i		
1	The	Ħ	i	1	
	1	i	i	14	i
		i	ì	To.	

