The Atlanta BeltLine

Quarterly Briefing June 6, 2017





@atlantabeltline





Housing Update

James Alexander, Housing Policy & Development Director





Where We Are Today: Equity & Affordability





NEW FUNDING STRATEGY

- \$15+ million commitment of TAD revenue over next three years:
 - 20% of available TAD increment
 - \$11.6M from 2016 bond issue
 - 75% of any mid-year increment

PROGRAMS

- Affordable Housing Trust Fund incentives
- Acquisition and predevelopment

PARTNERSHIPS (in addition to Invest Atlanta and City of Atlanta)

- Atlanta Housing Authority: Englewood partnership
- Atlanta BeltLine Partnership: Homeowner education workshops

Where We Are Today: Equity & Affordability



ACTIVE 2017 PROJECTS IN TAD (335+ UNITS)

Project	N'hood	Affordable/ Workforce Units	Partners
670 Dekalb	Inman Park/ O4W (NE)	36	Invest Atlanta, ABI
Gateway Capitol View	Capitol View (SW)	160	Invest Atlanta, Georgia DCA
Phoenix House	Capitol View (SW)	69	Invest Atlanta, Georgia DCA
Adair Court	Adair Park (SW)	70	Invest Atlanta, Georgia DCA, ABI
1016 Monroe	Midtown (NE)	20%+	Invest Atlanta, ABI
Lofts at Reynoldstown Crossing (II)	Reynoldstown (NE/SE)	40%+	Invest Atlanta, ABI
TOTAL		335+ units	

670 DeKalb – NAP



Spotlight



Adair Court

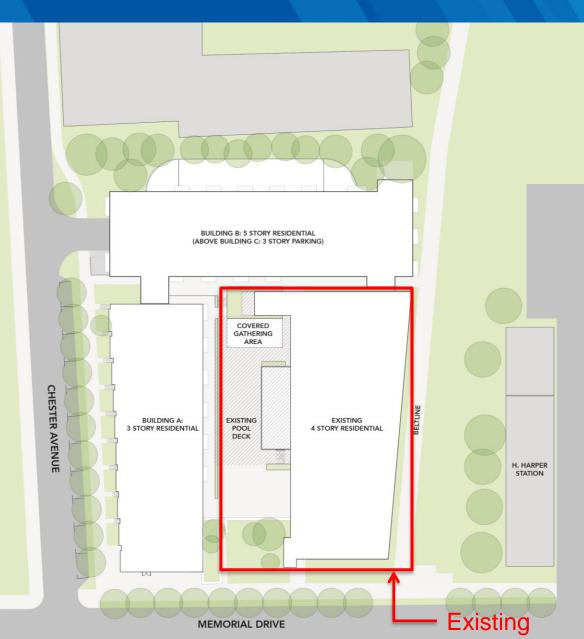








Lofts at
Reynoldstown
Crossing II





Transit Update

Henry Ikwut-Ukwa, Transportation Director



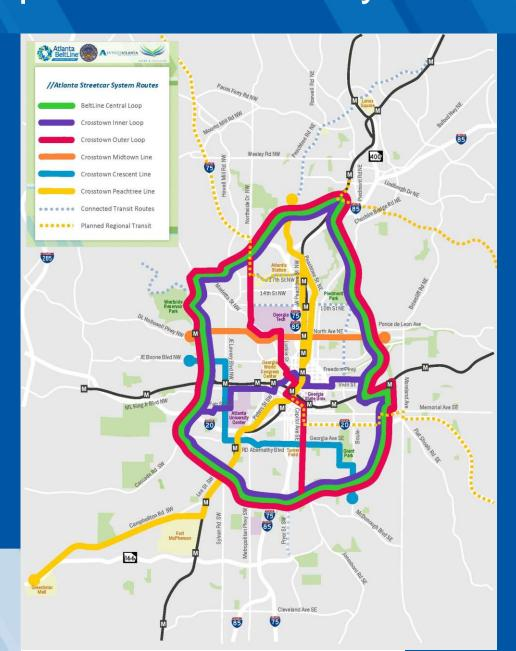


Proposed Streetcar System



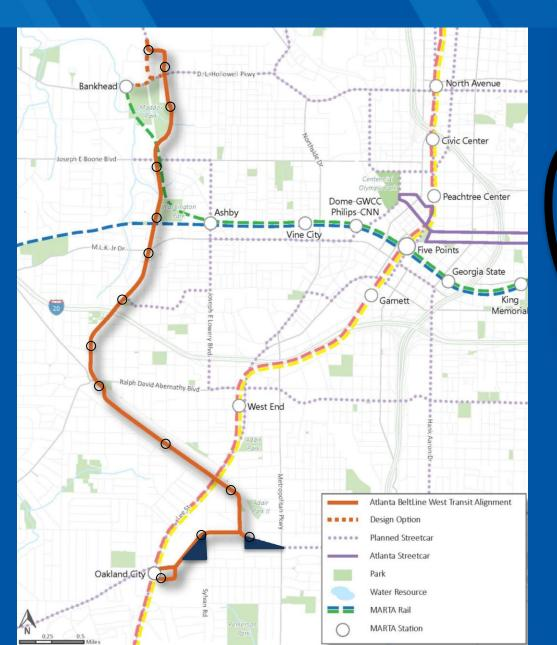
- Atlanta BeltLine
 Planning Area
 overlaps with Streetcar
 System Plan
- Transit has been at the heart of the Atlanta BeltLine from the start
- SSP focused on the Atlanta BeltLine and connectivity with MARTA and the City's core
- Policy framework for 50+ miles of streetcar service
- Adopted by City Council in Dec 2015





Atlanta BeltLine West







Atlanta BeltLine East

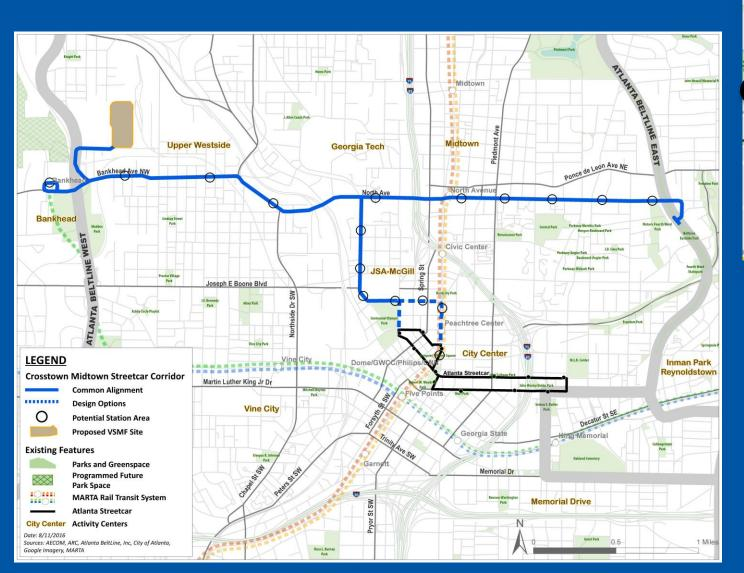






Crosstown Midtown

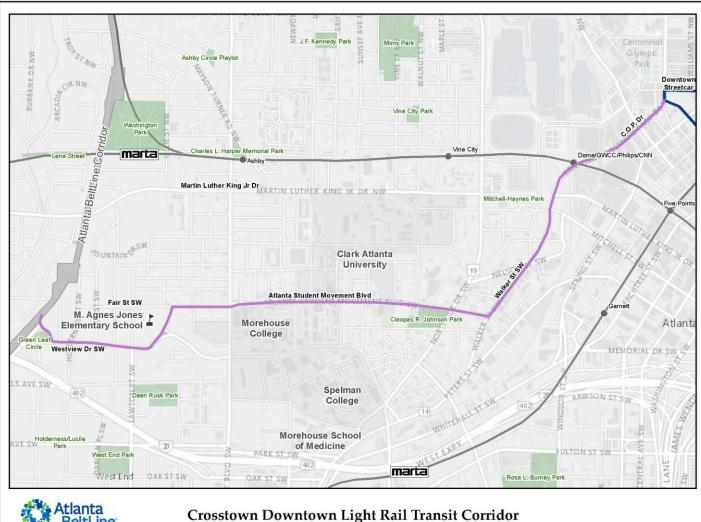






Crosstown Downtown







Environmental Review

Streetcar Corridor	Project Status	
Atlanta BeltLine West	Final Submittal is at FTA now	
Atlanta BeltLine East	Expecting to submit to FTA mid 2017	
Crosstown Midtown	Awaiting 1 st Round of FTA Comments	
Crosstown Downtown	Expecting to submit to FTA mid 2017	

Streetscapes Update

Henry Ikwut-Ukwa, Transportation Director





RENEWATLANTA

Complete Street

- A transportation corridor for users of all modes and abilities.
- A foundation for a safe, vibrant, and livable community.
- For everyone.



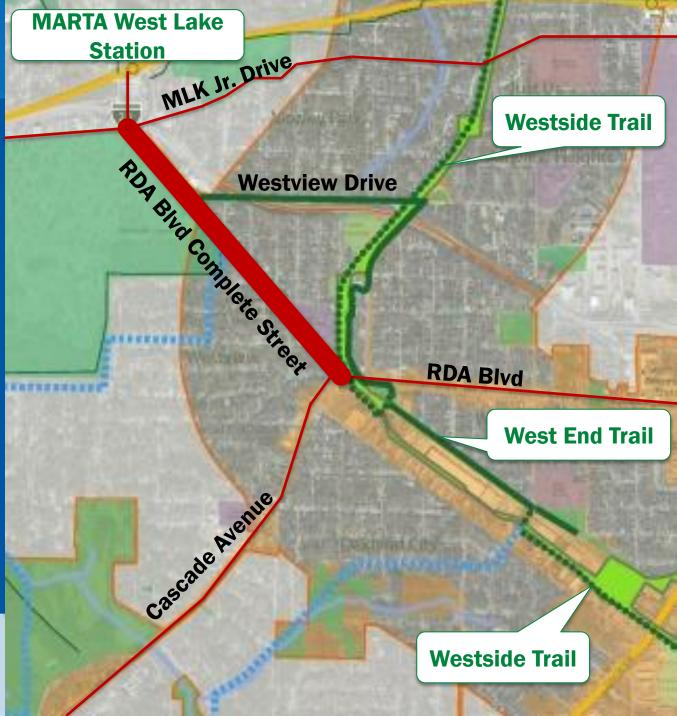




Ralph David Abernathy Blvd (SR139)

- 1.2 miles from Cascade Avenue to MLK Jr. Drive
- MARTA West
 Lake Station,
 Lionel Hampton
 Trail, Westview
 Cemetery,
 Westside Trail





University Avenue Scoping

Project Corridor runs 2~ miles along Avon Ave. and University Ave., from Murphy Ave. to Hank Aaron Dr. and includes a ½-mile buffer on both sides and ends of project corridor.

Project Purpose is to define a vision and long-term configuration of the Avon Ave./University Ave. corridor, to provide a safe and efficient facility for all users, in the context of imminent and future corridor redevelopment

Contract Negotiations Underway with expected NTP in August 2017. GDOT Concept Report expected in June 2018





Trails Update


Lee Harrop, Program Director







Trail pours have been completed between Ralph David Abernathy Blvd & Lucile Ave, at Lawton St, and the Donnelly entrance








The first native warmseason grass plugs have been planted east of Murphy Ave and between Lena St and the MLK bridge







 Lights have been installed from Lena St to almost Fair St and from University Ave to Allene Ave







 Pedestrian handrails have been installed on the MLK pedestrian bridge










Concrete pads were installed along Lawton St for the reset bus stop on the east side of the street near Donnelly







The trail
 continues to
 be an active
 construction
 zone – please
 stay off of the
 trail!







Paving is 95% complete







- Lighting has been installed and we will install cameras in the coming weeks
- Planting is ongoing for this season







Krog Street tunnel partial closures:

- Northbound: June 12-30
- Southbound: July 1-21
- Between 9:30

 a.m. and 3:30
 p.m. each day







- Irwin Street: Road Closure June 5-10
- Emergency repairs to speed table





Design Update

Fred Yalouris, Design Director



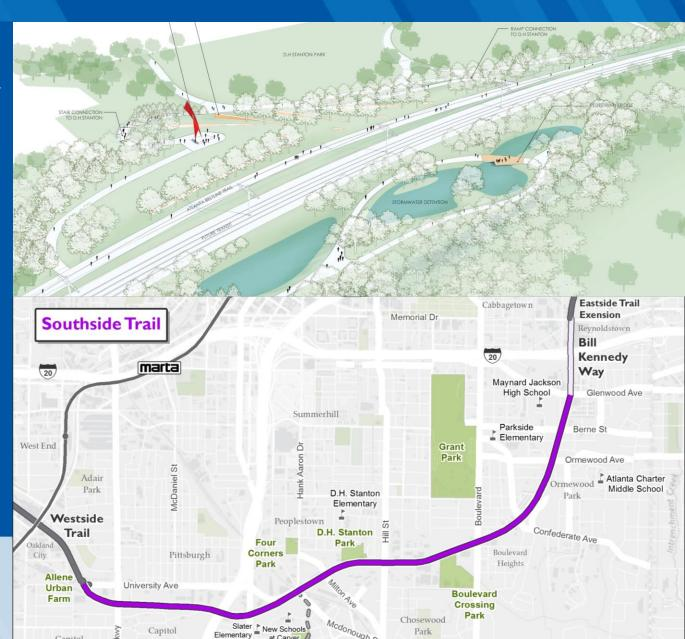


Southside Trail Design




- 4 miles, University
 Ave to Glenwood
 Ave
- 50% complete with design
- 18-24 month design process
- ABI to return to community late 2017
- BeltLine Spaces





Art on the Atlanta BeltLine

- 8th Season
- Call for Artists closed May 1
- Over 300
 Submissions
 from Local,
 Regional,
 National and
 International
 Artists
- Lantern Parade Kickoff September 9th





Planning & Community Engagement Update

Beth McMillan, Planning & Community Engagement Director

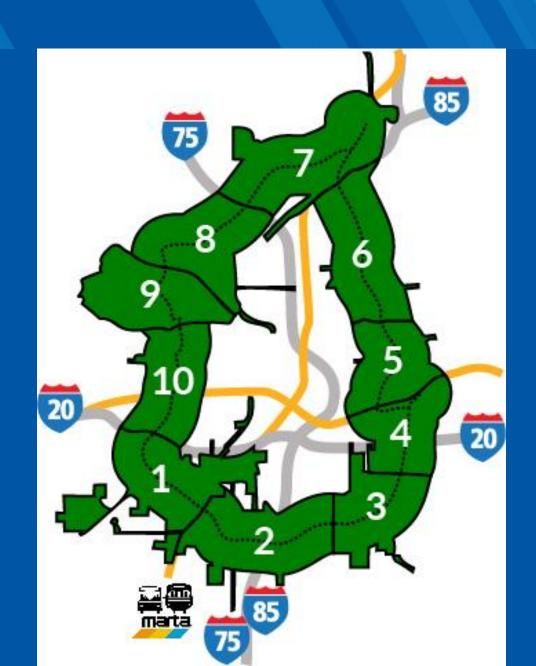






- 10 SubareaMaster PlanUpdates
 - Originally adopted between 2009 and 2012
 - Updates will occur over the next three years in all geographies of the Atlanta BeltLine







Community Engagement

- Westside Trail Construction
- Eastside Trail
 Construction
- Southside TrailDesign
- Ralph David
 Abernathy and
 University Avenue
 Redesign
- NEPA Transit
 Clearence
- Subarea Master Plan Updates
- Proactive Rezoning





Thank you!





@AtlantaBeltLine // engage@atlbeltline.org

The Atlanta BeltLine Partnership

Quarterly Briefing June 6, 2017



(y) @atlantabeltline

@atlantabeltline





Atlanta BeltLine Partnership

- Enable the Project
- Engage the Public
- Empower the Residents







Enable the Project

- SID legislation introduced in Georgia House of Representatives
- Launching capital campaign to build interim trails
- 2016 Partners' Report available at BeltLine.org/ABPPartnerReport





Washington Park Jamboree and Play Day

- Free fitness classes and demonstrations
- Trained coaches
 provided instruction
 across a variety of
 sports and activities
- Healthy eating options
- Games and music





A Slice of Summer at Skyline Park

- Continuing to build our base of support
- Relaunch of donor perks program
- BeltLine.org/Donor





Run.Walk.Go! Race Series

- Westside 5K on July 15
- Eastside 10K on December 2
- Westside 5K early bird registration available through June 15
- Save \$5 more by registering for both races at the same time
- BeltLine.org/Westside5
 K







Atlanta BeltLine Tours

- Bus
- Bike
- Walking
- BeltLine.org/Tours















The Mission Continues: Operation Westside Surge

- Veterans work
 alongside local
 partners and
 volunteers in a single
 city over a week-long
 project
- Volunteers will clear brush, transform empty lots into greenspace and build shade structures for the Westside Trail





Empower the Residents

Equitable Development & Affordable Housing

- The Power of "We" Thought Leadership series
- Next free homeowner empowerment workshop:
 - 9:30 am-12:30 pm, Sat.
 June 24 @ Lang Carson
 Community Center
- Resource guide for existing homeowners
- BeltLine.org/Homeowner-Empowerment-Workshops for more info





HOME » PEOPLE, PLACES, PARKS

Power Of "We" (Part 3)





<u>The Atlanta BeltLine Partnership</u> is elevating solutions to Atlanta's affordable housing needs via a series of articles from our public, private, philanthropic, nonprofit, and community partners who – through <u>"The Power of We"</u> – can help define a coordinated set of policies, programs and resources that build and preserve affordable living opportunities for all. Last month, we shared examples of <u>impactful investments of public capital</u> <u>generating affordable workforce housing</u>. This month, Georgia ACT and the TransFormation Alliance speak to the critical role of nonprofit advocacy and community-based leadership.

Empower the Residents

Improving Health Outcomes

- Westside TrailCommunity HealthGrant Program
- \$500K investment by Kaiser Permanente to support health programming along Westside Trail
- Applications currently being reviewed; grants to be awarded this summer
- BeltLine.org/Healthgrant s







Thank you! Please stop by our table!



info@atlblp.org // 404-446-4404